Zoom Webinar Instructions THOMPSON SIGNAGE & WAYFINDING COMMUNITY WORKSHOP

We'll be starting in a few minutes; we're waiting for all registered attendees to arrive.

Please make sure you have either called into the telephone number provided or "Use Mic and Speakers" to listen to the webinar through your computer speakers (if available).




Zoom Webinar Control Panel Guide

• Attendee Controls — As an attendee, you can mute/unmute your audio, virtually raise your hand, and send messages to others.



- Audio Settings Audio Settings (only visible if the host hasn't granted you permission to talk): Change your audio settings. You can also click the upward arrow (^) next to change your speaker.
- Question & Answer Pane Open the Q&A window, allowing you to ask questions to the host and panelists. They can either reply back to you via text in the Q&A window or answer your question live. Type your question and click **Send** to submit it to the organizer.
 - The host can also answer your question live (out loud). You will see a notification in the Q&A window if the host plans to do this.
- Leave Meeting Click Leave meeting to leave the webinar at any time. If you leave, you can rejoin if the webinar is still in progress, until the host has locked the webinar.





Wayfinding Community Workshop

THOMPSON SIGNAGE & WAYFINDING


What We'll Be Covering Today

Introductions

Project Purpose

Existing Conditions

Discussion & Individual Tasks





Overview

What's this session about?

We've brought you together to share information about the current state of the project as well as to gather ideas you may have about wayfinding signs in Thompson.

Why are we here?

This is our opportunity to collaborate with a wide community of people involved with or affected by this project.

What's the goal?

Through a series of creative tasks, you will provide your ideas and inputs into the project which will inform the digital component of Thompson's Wayfinding & Signage Plan.



Tonight's Speakers

Kelsey Giansanti

Project Lead, CHA Consulting, Inc.



John Guszkowski

Lead Planner, CHA Consulting, Inc.



Elizabeth Brown

Community Planner, National Park Service



Tyra Penn-Gesek

Director, Planning & Dev. Town of Thompson, CT





What is Wayfinding?





The ability to navigate a Town is vitally important to its economic prosperity. Visitors to a community need to be able to orient, find local services and points of interest, and feel that they can safely travel to their destination by whatever mode (transit, automotive, bicycle or pedestrian) selected.



Project Goals

- Design signage and wayfinding that helps residents and visitors be able to orient, find local services and points of interest and feel that they can safely travel to their destination by whatever mode (transit, automotive, bicycle or pedestrian) selected.
- Develop a design guideline and standards document for the Town that clearly identifies all potential wayfinding signage location, finalized signage design including specifications, material selection, and potential manufacturing options.

Recreational Assets

 Today we will also be asking about recreation in Thompson, as part of an effort to create a "Trail Town" Action Plan with the Thompson Trails Committee and Air Line State Park Trail 12 Town Task Force.



How would you describe the **character** of Thompson? Select all that apply.



What **modes** of travel do you use in Thompson? Select all that apply.



Existing Conditions















Existing
Conditions









What do you think of the **existing** signage conditions? Select all that apply.



Types of Signs



Gateway Signs



Historic Signs




Pedestrian



Auto Signs




Bike/Trail Signs



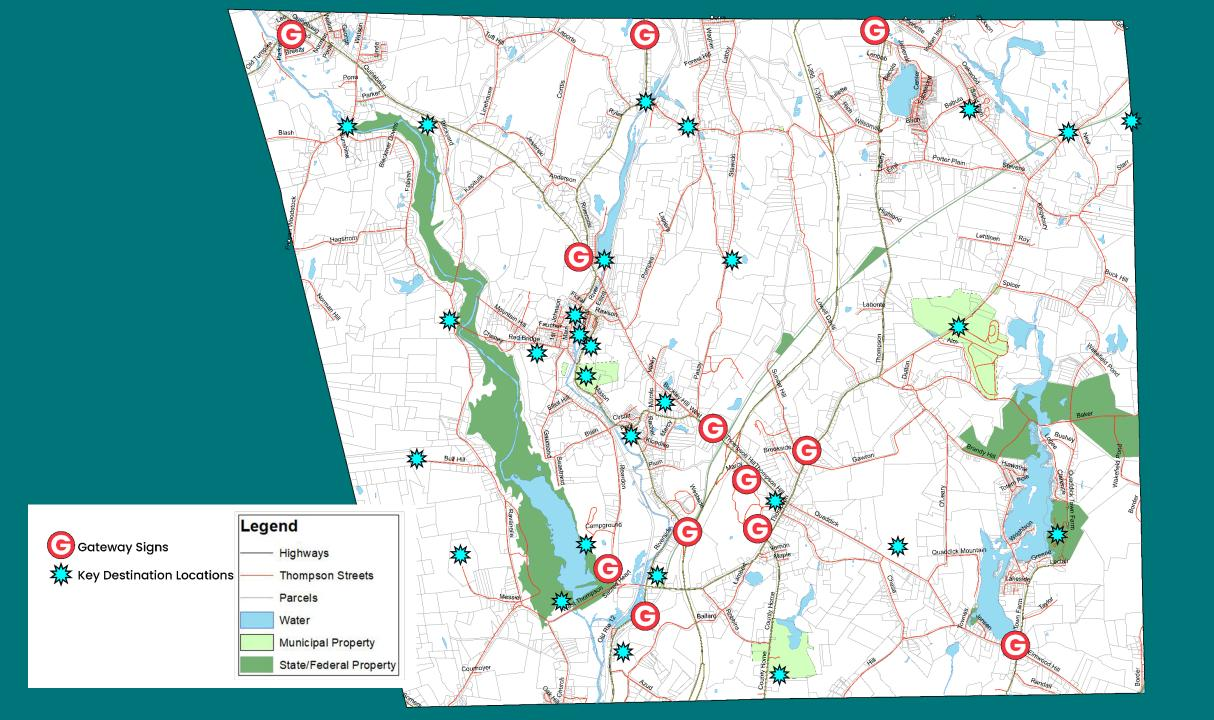
Attraction

What types of signs do you think Thompson needs the **most**? Select all that apply.





Key Destination Locations



Key Destination Locations

- I. Thompson Town Hall
- 2. Thompson Hill / Green
- 3. Riverside Park
- 4. Heritage Way Park
- 5. Duhamel Pond Park
- 6. Little League Complex
- 7. Bull Hill Soccer Complex
- 8. Thompson Public Library
- 9. Tri-State Marker
- 10. Train Wreck Site / Air Line Trail

- 11. Quaddick State Park
- 12. Quinnatissett Golf Course
- 13. Air Line Trail Parking Area/Trailhead
- 14. West Thompson Dam Recreation Area
- 15. Grosvenordale Mill & Little Park
- 16. Thompson Highway Garage
- 17. Army Corps/West Thompson Recreation
- 18. Quinebaug River Boat Launch
- 19. Blackmer's Farm
- 20. Bull Hill Recreation

- 21. Tourtellotte High School
- 22. Wilsonville Village/Mill
- 23. Army Corps/
 - West Thompson Recreation
- 24. Mill Pond Park Area
- 25. Fort Hill Farm




What do you think are the KEY destination locations in Thompson? Select all that apply.



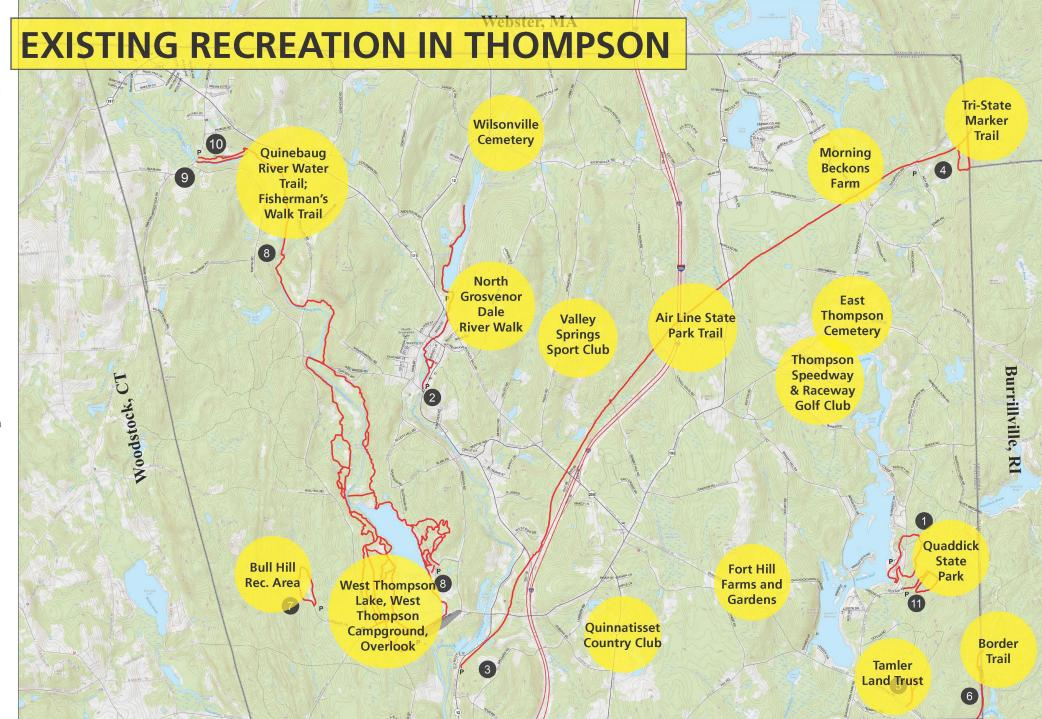
Town of Thompson



- Quaddick State Park
 (Red Trail)
- 2. North Grosvenor Dale River Walk
- 3. Airline Trail
- 4. Tri-State Marker Trail
- 5. Tamler Preserve
- 6. Border Trail
- 7. Bull Hill Recreation Area
- 8. West Thompson Lake
- 9. Fisherman's Walk Trail
- 10. Fabyan Boat Launch
- 11. Leclair Trail

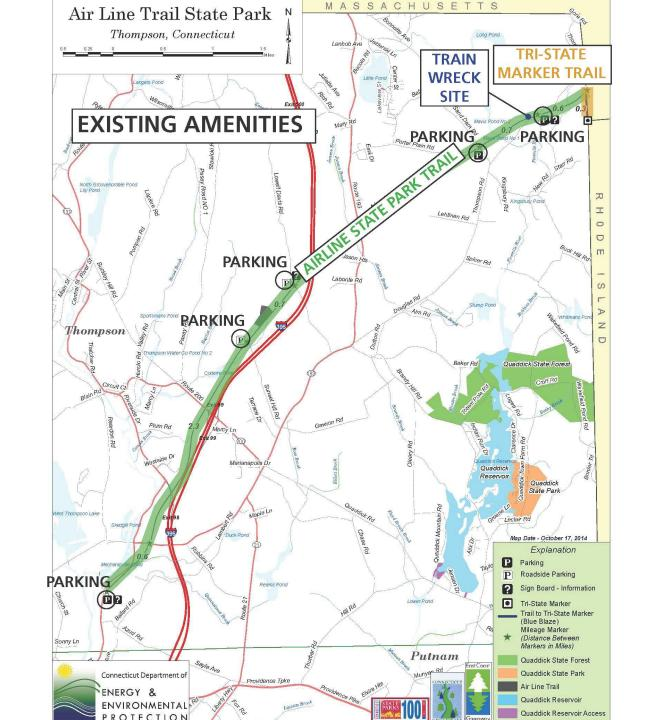


Created for the Thompson Trails Committee



What kinds of recreation activities do you like to do in Thompson? Select all that apply.





How do you access the Air Line State Park Trail? Select all that apply.



Great East Thompson Train Wreck

- What is the "Great East Thompson Train Wreck"?
- What is our partnership with NPS?
 - How does it relate to Wayfinding?





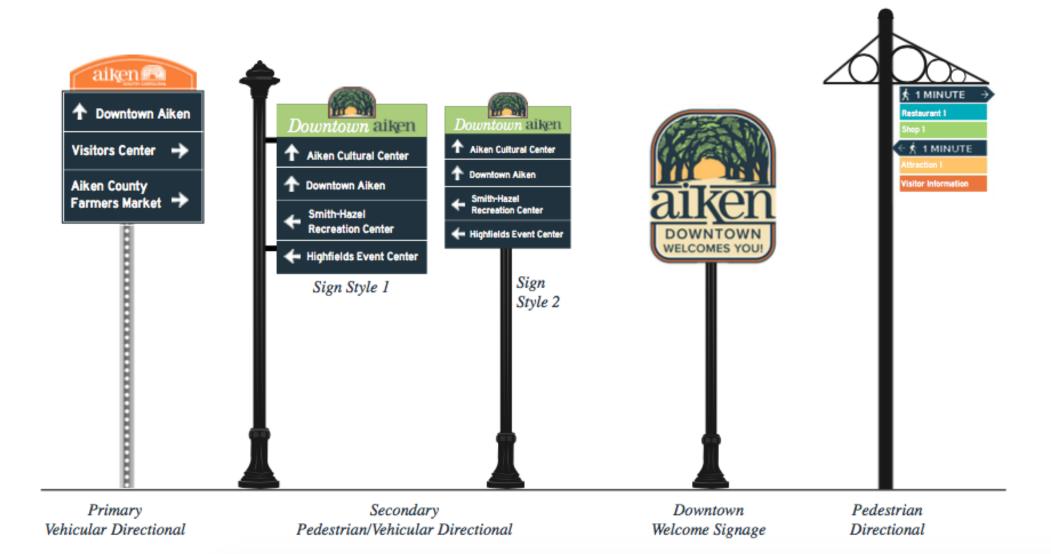
How would you like to learn more about the historic "**Great East Thompson Train Wreck**" event at the site along the Air Line State Park Trail? Please select your **favorite** option.



Signage Design Examples



Signage Design Examples



Please vote for the image you like the most.





Next Steps





- Work with stakeholders on finalizing destination locations based on community input
- Choose a Signage Design
- Develop a draft plan

Wayfinding Survey


Share additional input & submit your questions by taking the Thompson Signage & Wayfinding Community Survey at:

www.surveymonkey.com/r/ThompsonCommunityWorkshop



Questions? Feel free to contact us.

- Tyra Penn-Gesek, Director, Planning & Dev., Town of Thompson, CT
 Email: <u>Planner@ThompsonCT.org</u>
- Kelsey Giansanti, Project Lead, Marketing & Public Relations Specialist, CHA
 Email: KGiansanti@CHACompanies.com
- Elizabeth Brown, Community Planner, National Park Service (NPS)
 Email: Elizabeth P Brown@nps.gov
- Stephanie Stroud, Community Planner, National Park Service (NPS)
 Email: Stephanie_Stroud@nps.gov



Thank You for participating!

THOMPSON SIGNAGE & WAYFINDING